

Chairman Richard Milanovich Agua Caliente Band of Cahuilla Indians 600 East Tahquitz Canyon Way Palm Springs, CA 92262

Re: San Ysidro Port of Entry Expansion Project, Section 106 Consultation

Attn: Mr. Richard M. Began, Tribal Historic Preservation Officer

Dear Chairman Milanovich,

The U.S. General Services Administration (GSA) is planning to expand and reconfigure the existing facilities at the San Ysidro U.S. Port of Entry (POE). This project is considered an undertaking subject to review under Section 106 (36 CFR Part 800) of the National Historic Preservation Act (NHPA).

The San Ysidro Port of Entry, located between San Diego, CA and Tijuana, Mexico, is the busiest port of entry in the United States (Fig 1). The San Ysidro Port of Entry functions as the inspection point for privately owned vehicles and pedestrians entering and leaving the U.S. As currently configured, the existing POE is insufficient in both space and design to handle the increasing pedestrian and vehicular traffic moving through the facility. Moreover, the Department of Homeland Security (DHS) is implementing programs both to increase security and to improve the flow of traffic at the U.S. borders. These programs require an increase in staff, space, and systems that cannot be accommodated in the current border station configuration (Fig 2).

In order to meet the increased traffic demands and new security programs, GSA is proposing to expand and reconfigure the existing border station. This project will include the demolition and new construction of most of the POE, including the main buildings and other support structures. In addition, a new southbound roadway with inspection facilities will be constructed to connect with Mexico's El Chaparral facility. The expanded facility will consist of 225,000 square feet of building space, 29 inbound vehicle lanes, two bus lanes, and six outbound vehicle lanes. The project is currently scheduled to be constructed in three phases, possibly commencing in 2010. GSA has carried out master planning studies of the site and has chosen a preferred master plan for the site (Fig 3).

We have determined that the Area of Potential Effect (APE) for this project encompasses the approximately 30 acres bordered by the U.S./Mexico international border to the south, Virginia Avenue to the west, and Camino de la Plaza to the north. On the east side, the APE is bordered by East San Ysidro Blvd and the railroad tracks (Figs 4-5)

Through consultation with the California Native American Heritage Commission, your tribe has been identified as potentially having a historical connection with the area. We request that you review the enclosed materials and inform us if you believe this project has potential to adversely impact resources significant to your tribe. A Section 106 consultation meeting regarding this project is currently scheduled for February 4, 2009 onsite at the San Ysidro POE. If you would like to participate in this consultation meeting, or if you have any questions, please contact me at jane.lehman@gsa.gov or (415) 522-3098.

Sincerely,

Jane Lehman Regional Historic Preservation Officer

JL: bfr

Enclosures

cc: Mr. M. Wayne Donaldson State Historic Preservation Officer California Department of Parks & Recreation Office of Historic Preservation 1416 9th St, Room 1442-7 Sacramento, CA 95814



Chairwoman Rhonda Welch-Sealco Barona Band of Mission Indians 1095 Barona Road Lakeside, CA 92040

Re: San Ysidro Port of Entry Expansion Project, Section 106 Consultation

Dear Chairwoman Welch-Sealco,

The U.S. General Services Administration (GSA) is planning to expand and reconfigure the existing facilities at the San Ysidro U.S. Port of Entry (POE). This project is considered an undertaking subject to review under Section 106 (36 CFR Part 800) of the National Historic Preservation Act (NHPA).

The San Ysidro Port of Entry, located between San Diego, CA and Tijuana, Mexico, is the busiest port of entry in the United States (Fig 1). The San Ysidro Port of Entry functions as the inspection point for privately owned vehicles and pedestrians entering and leaving the U.S. As currently configured, the existing POE is insufficient in both space and design to handle the increasing pedestrian and vehicular traffic moving through the facility. Moreover, DHS is implementing programs both to increase security and to improve the flow of traffic at the U.S. borders. These programs require an increase in staff, space, and systems that cannot be accommodated in the current border station configuration (Fig 2).

In order to meet the increased traffic demands and new security programs, GSA is proposing to expand and reconfigure the existing border station. This project will include the demolition and new construction of most of the POE, including the main buildings and other support structures. In addition, a new southbound roadway with inspection facilities will be constructed to connect with Mexico's El Chaparral facility. The expanded facility will consist of 225,000 square feet of building space, 29 inbound vehicle lanes, two bus lanes, and six outbound vehicle lanes. The project is currently scheduled to be constructed in three phases, possibly commencing in 2010. GSA has carried out master planning studies of the site and has chosen a preferred master plan for the site (Fig 3).

Through consultation with the California Native American Heritage Commission, your tribe has been identified as potentially having a historical connection with the area. We request that you review the enclosed materials and inform us if you believe this project has potential to adversely impact resources significant to your tribe. A consultation meeting regarding this project is currently scheduled for February 4, 2009 onsite at the San Ysidro POE. If you would like to participate in this consultation meeting, or if you have any questions, please contact me at jane.lehman@gsa.gov or (415) 522-3098.

Sincerely,

Jane Lehman Regional Historic Preservation Officer

JL: bfr

Enclosures

cc: Mr. M. Wayne Donaldson State Historic Preservation Officer California Department of Parks & Recreation Office of Historic Preservation 1416 9th St, Room 1442-7 Sacramento, CA 95814



Chairman John James Cabazon Band of Mission Indians 84-245 Indio Springs Parkway Indio, CA 92203

Re: San Ysidro Port of Entry Expansion Project, Section 106 Consultation

Dear Chairman James,

The U.S. General Services Administration (GSA) is planning to expand and reconfigure the existing facilities at the San Ysidro U.S. Port of Entry (POE). This project is considered an undertaking subject to review under Section 106 (36 CFR Part 800) of the National Historic Preservation Act (NHPA).

The San Ysidro Port of Entry, located between San Diego, CA and Tijuana, Mexico, is the busiest port of entry in the United States (Fig 1). The San Ysidro Port of Entry functions as the inspection point for privately owned vehicles and pedestrians entering and leaving the U.S. As currently configured, the existing POE is insufficient in both space and design to handle the increasing pedestrian and vehicular traffic moving through the facility. Moreover, DHS is implementing programs both to increase security and to improve the flow of traffic at the U.S. borders. These programs require an increase in staff, space, and systems that cannot be accommodated in the current border station configuration (Fig 2).

In order to meet the increased traffic demands and new security programs, GSA is proposing to expand and reconfigure the existing border station. This project will include the demolition and new construction of most of the POE, including the main buildings and other support structures. In addition, a new southbound roadway with inspection facilities will be constructed to connect with Mexico's El Chaparral facility. The expanded facility will consist of 225,000 square feet of building space, 29 inbound vehicle lanes, two bus lanes, and six outbound vehicle lanes. The project is currently scheduled to be constructed in three phases, possibly commencing in 2010. GSA has carried out master planning studies of the site and has chosen a preferred master plan for the site (Fig 3).

Through consultation with the California Native American Heritage Commission, your tribe has been identified as potentially having a historical connection with the area. We request that you review the enclosed materials and inform us if you believe this project has potential to adversely impact resources significant to your tribe. A consultation meeting regarding this project is currently scheduled for February 4, 2009 onsite at the San Ysidro POE. If you would like to participate in this consultation meeting, or if you have any questions, please contact me at jane.lehman@gsa.gov or (415) 522-3098.

Sincerely,

Jane Lehman Regional Historic Preservation Officer

JL: bfr

Enclosures

cc: Mr. M. Wayne Donaldson State Historic Preservation Officer California Department of Parks & Recreation Office of Historic Preservation 1416 9th St, Room 1442-7 Sacramento, CA 95814



Chairman H. Paul Cuero Campo Band of Kumeyaay Indians 36190 Church Road, Suite 1 Campo, CA 91906

Re: San Ysidro Port of Entry Expansion Project, Section 106 Consultation

Dear Chairman Cuero,

The U.S. General Services Administration (GSA) is planning to expand and reconfigure the existing facilities at the San Ysidro U.S. Port of Entry (POE). This project is considered an undertaking subject to review under Section 106 (36 CFR Part 800) of the National Historic Preservation Act (NHPA).

The San Ysidro Port of Entry, located between San Diego, CA and Tijuana, Mexico, is the busiest port of entry in the United States (Fig 1). The San Ysidro Port of Entry functions as the inspection point for privately owned vehicles and pedestrians entering and leaving the U.S. As currently configured, the existing POE is insufficient in both space and design to handle the increasing pedestrian and vehicular traffic moving through the facility. Moreover, DHS is implementing programs both to increase security and to improve the flow of traffic at the U.S. borders. These programs require an increase in staff, space, and systems that cannot be accommodated in the current border station configuration (Fig 2).

In order to meet the increased traffic demands and new security programs, GSA is proposing to expand and reconfigure the existing border station. This project will include the demolition and new construction of most of the POE, including the main buildings and other support structures. In addition, a new southbound roadway with inspection facilities will be constructed to connect with Mexico's El Chaparral facility. The expanded facility will consist of 225,000 square feet of building space, 29 inbound vehicle lanes, two bus lanes, and six outbound vehicle lanes. The project is currently scheduled to be constructed in three phases, possibly commencing in 2010. GSA has carried out master planning studies of the site and has chosen a preferred master plan for the site (Fig 3).

Through consultation with the California Native American Heritage Commission, your tribe has been identified as potentially having a historical connection with the area. We request that you review the enclosed materials and inform us if you believe this project has potential to adversely impact resources significant to your tribe. A consultation meeting regarding this project is currently scheduled for February 4, 2009 onsite at the San Ysidro POE. If you would like to participate in this consultation meeting, or if you have any questions, please contact me at jane.lehman@gsa.gov or (415) 522-3098.

Sincerely,

Jane Lehman Regional Historic Preservation Officer

JL: bfr

Enclosures

cc: Mr. M. Wayne Donaldson State Historic Preservation Officer California Department of Parks & Recreation Office of Historic Preservation 1416 9th St, Room 1442-7 Sacramento, CA 95814



Chairman Harlan Pinto Cuyapaipe Band of Mission Indians 4054 Willows Road Alpine, CA 91903-2250

Re: San Ysidro Port of Entry Expansion Project, Section 106 Consultation

Dear Chairman Pinto,

The U.S. General Services Administration (GSA) is planning to expand and reconfigure the existing facilities at the San Ysidro U.S. Port of Entry (POE). This project is considered an undertaking subject to review under Section 106 (36 CFR Part 800) of the National Historic Preservation Act (NHPA).

The San Ysidro Port of Entry, located between San Diego, CA and Tijuana, Mexico, is the busiest port of entry in the United States (Fig 1). The San Ysidro Port of Entry functions as the inspection point for privately owned vehicles and pedestrians entering and leaving the U.S. As currently configured, the existing POE is insufficient in both space and design to handle the increasing pedestrian and vehicular traffic moving through the facility. Moreover, DHS is implementing programs both to increase security and to improve the flow of traffic at the U.S. borders. These programs require an increase in staff, space, and systems that cannot be accommodated in the current border station configuration (Fig 2).

In order to meet the increased traffic demands and new security programs, GSA is proposing to expand and reconfigure the existing border station. This project will include the demolition and new construction of most of the POE, including the main buildings and other support structures. In addition, a new southbound roadway with inspection facilities will be constructed to connect with Mexico's El Chaparral facility. The expanded facility will consist of 225,000 square feet of building space, 29 inbound vehicle lanes, two bus lanes, and six outbound vehicle lanes. The project is currently scheduled to be constructed in three phases, possibly commencing in 2010. GSA has carried out master planning studies of the site and has chosen a preferred master plan for the site (Fig 3).

Through consultation with the California Native American Heritage Commission, your tribe has been identified as potentially having a historical connection with the area. We request that you review the enclosed materials and inform us if you believe this project has potential to adversely impact resources significant to your tribe. A consultation meeting regarding this project is currently scheduled for February 4, 2009 onsite at the San Ysidro POE. If you would like to participate in this consultation meeting, or if you have any questions, please contact me at jane.lehman@gsa.gov or (415) 522-3098.

Sincerely,

Jane Lehman Regional Historic Preservation Officer

JL: bfr

Enclosures

cc: Mr. M. Wayne Donaldson State Historic Preservation Officer California Department of Parks & Recreation Office of Historic Preservation 1416 9th St, Room 1442-7 Sacramento, CA 95814



Chairman Leon Acebedo Jamul Band of Mission Indians 13910 Lyons Valley Road Jamul, CA 91935

Re: San Ysidro Port of Entry Expansion Project, Section 106 Consultation

Dear Chairman Acebedo,

The U.S. General Services Administration (GSA) is planning to expand and reconfigure the existing facilities at the San Ysidro U.S. Port of Entry (POE). This project is considered an undertaking subject to review under Section 106 (36 CFR Part 800) of the National Historic Preservation Act (NHPA).

The San Ysidro Port of Entry, located between San Diego, CA and Tijuana, Mexico, is the busiest port of entry in the United States (Fig 1). The San Ysidro Port of Entry functions as the inspection point for privately owned vehicles and pedestrians entering and leaving the U.S. As currently configured, the existing POE is insufficient in both space and design to handle the increasing pedestrian and vehicular traffic moving through the facility. Moreover, DHS is implementing programs both to increase security and to improve the flow of traffic at the U.S. borders. These programs require an increase in staff, space, and systems that cannot be accommodated in the current border station configuration (Fig 2).

In order to meet the increased traffic demands and new security programs, GSA is proposing to expand and reconfigure the existing border station. This project will include the demolition and new construction of most of the POE, including the main buildings and other support structures. In addition, a new southbound roadway with inspection facilities will be constructed to connect with Mexico's El Chaparral facility. The expanded facility will consist of 225,000 square feet of building space, 29 inbound vehicle lanes, two bus lanes, and six outbound vehicle lanes. The project is currently scheduled to be constructed in three phases, possibly commencing in 2010. GSA has carried out master planning studies of the site and has chosen a preferred master plan for the site (Fig 3).

Through consultation with the California Native American Heritage Commission, your tribe has been identified as potentially having a historical connection with the area. We request that you review the enclosed materials and inform us if you believe this project has potential to adversely impact resources significant to your tribe. A consultation meeting regarding this project is currently scheduled for February 4, 2009 onsite at the San Ysidro POE. If you would like to participate in this consultation meeting, or if you have any questions, please contact me at jane.lehman@gsa.gov or (415) 522-3098.

Sincerely,

Jane Lehman Regional Historic Preservation Officer

JL: bfr

Enclosures

cc: Mr. M. Wayne Donaldson State Historic Preservation Officer California Department of Parks & Recreation Office of Historic Preservation 1416 9th St, Room 1442-7 Sacramento, CA 95814



Chairwoman Gwendolyn Parada La Posta Band of Mission Indians 1048 Crestwood Road Boulevard, CA 92905

Re: San Ysidro Port of Entry Expansion Project, Section 106 Consultation

Dear Chairwoman Parada,

The U.S. General Services Administration (GSA) is planning to expand and reconfigure the existing facilities at the San Ysidro U.S. Port of Entry (POE). This project is considered an undertaking subject to review under Section 106 (36 CFR Part 800) of the National Historic Preservation Act (NHPA).

The San Ysidro Port of Entry, located between San Diego, CA and Tijuana, Mexico, is the busiest port of entry in the United States (Fig 1). The San Ysidro Port of Entry functions as the inspection point for privately owned vehicles and pedestrians entering and leaving the U.S. As currently configured, the existing POE is insufficient in both space and design to handle the increasing pedestrian and vehicular traffic moving through the facility. Moreover, DHS is implementing programs both to increase security and to improve the flow of traffic at the U.S. borders. These programs require an increase in staff, space, and systems that cannot be accommodated in the current border station configuration (Fig 2).

In order to meet the increased traffic demands and new security programs, GSA is proposing to expand and reconfigure the existing border station. This project will include the demolition and new construction of most of the POE, including the main buildings and other support structures. In addition, a new southbound roadway with inspection facilities will be constructed to connect with Mexico's El Chaparral facility. The expanded facility will consist of 225,000 square feet of building space, 29 inbound vehicle lanes, two bus lanes, and six outbound vehicle lanes. The project is currently scheduled to be constructed in three phases, possibly commencing in 2010. GSA has carried out master planning studies of the site and has chosen a preferred master plan for the site (Fig 3).

Through consultation with the California Native American Heritage Commission, your tribe has been identified as potentially having a historical connection with the area. We request that you review the enclosed materials and inform us if you believe this project has potential to adversely impact resources significant to your tribe. A consultation meeting regarding this project is currently scheduled for February 4, 2009 onsite at the San Ysidro POE. If you would like to participate in this consultation meeting, or if you have any questions, please contact me at jane.lehman@gsa.gov or (415) 522-3098.

Sincerely,

Jane Lehman Regional Historic Preservation Officer

JL: bfr

Enclosures

cc: Mr. M. Wayne Donaldson State Historic Preservation Officer California Department of Parks & Recreation Office of Historic Preservation 1416 9th St, Room 1442-7 Sacramento, CA 95814



Spokeswoman Catherine Saubel Los Coyotes Band of Mission Indians 2300 Camino San Ignacio Warner Springs, CA 92086

Re: San Ysidro Port of Entry Expansion Project, Section 106 Consultation

Dear Spokeswoman Saubel,

The U.S. General Services Administration (GSA) is planning to expand and reconfigure the existing facilities at the San Ysidro U.S. Port of Entry (POE). This project is considered an undertaking subject to review under Section 106 (36 CFR Part 800) of the National Historic Preservation Act (NHPA).

The San Ysidro Port of Entry, located between San Diego, CA and Tijuana, Mexico, is the busiest port of entry in the United States (Fig 1). The San Ysidro Port of Entry functions as the inspection point for privately owned vehicles and pedestrians entering and leaving the U.S. As currently configured, the existing POE is insufficient in both space and design to handle the increasing pedestrian and vehicular traffic moving through the facility. Moreover, DHS is implementing programs both to increase security and to improve the flow of traffic at the U.S. borders. These programs require an increase in staff, space, and systems that cannot be accommodated in the current border station configuration (Fig 2).

In order to meet the increased traffic demands and new security programs, GSA is proposing to expand and reconfigure the existing border station. This project will include the demolition and new construction of most of the POE, including the main buildings and other support structures. In addition, a new southbound roadway with inspection facilities will be constructed to connect with Mexico's El Chaparral facility. The expanded facility will consist of 225,000 square feet of building space, 29 inbound vehicle lanes, two bus lanes, and six outbound vehicle lanes. The project is currently scheduled to be constructed in three phases, possibly commencing in 2010. GSA has carried out master planning studies of the site and has chosen a preferred master plan for the site (Fig 3).

Through consultation with the California Native American Heritage Commission, your tribe has been identified as potentially having a historical connection with the area. We request that you review the enclosed materials and inform us if you believe this project has potential to adversely impact resources significant to your tribe. A consultation meeting regarding this project is currently scheduled for February 4, 2009 onsite at the San Ysidro POE. If you would like to participate in this consultation meeting, or if you have any questions, please contact me at jane.lehman@gsa.gov or (415) 522-3098.

Sincerely,

Jane Lehman Regional Historic Preservation Officer

JL: bfr

Enclosures

cc: Mr. M. Wayne Donaldson State Historic Preservation Officer California Department of Parks & Recreation Office of Historic Preservation 1416 9th St, Room 1442-7 Sacramento, CA 95814



Chairman Leroy Elliott Manzanita Band of Mission Indians 6 Old Mine Rd Boulevard, CA 91905

Re: San Ysidro Port of Entry Expansion Project, Section 106 Consultation

Dear Chairman Elliott,

The U.S. General Services Administration (GSA) is planning to expand and reconfigure the existing facilities at the San Ysidro U.S. Port of Entry (POE). This project is considered an undertaking subject to review under Section 106 (36 CFR Part 800) of the National Historic Preservation Act (NHPA).

The San Ysidro Port of Entry, located between San Diego, CA and Tijuana, Mexico, is the busiest port of entry in the United States (Fig 1). The San Ysidro Port of Entry functions as the inspection point for privately owned vehicles and pedestrians entering and leaving the U.S. As currently configured, the existing POE is insufficient in both space and design to handle the increasing pedestrian and vehicular traffic moving through the facility. Moreover, DHS is implementing programs both to increase security and to improve the flow of traffic at the U.S. borders. These programs require an increase in staff, space, and systems that cannot be accommodated in the current border station configuration (Fig 2).

In order to meet the increased traffic demands and new security programs, GSA is proposing to expand and reconfigure the existing border station. This project will include the demolition and new construction of most of the POE, including the main buildings and other support structures. In addition, a new southbound roadway with inspection facilities will be constructed to connect with Mexico's El Chaparral facility. The expanded facility will consist of 225,000 square feet of building space, 29 inbound vehicle lanes, two bus lanes, and six outbound vehicle lanes. The project is currently scheduled to be constructed in three phases, possibly commencing in 2010. GSA has carried out master planning studies of the site and has chosen a preferred master plan for the site (Fig 3).

Through consultation with the California Native American Heritage Commission, your tribe has been identified as potentially having a historical connection with the area. We request that you review the enclosed materials and inform us if you believe this project has potential to adversely impact resources significant to your tribe. A consultation meeting regarding this project is currently scheduled for February 4, 2009 onsite at the San Ysidro POE. If you would like to participate in this consultation meeting, or if you have any questions, please contact me at jane.lehman@gsa.gov or (415) 522-3098.

Sincerely,

Jane Lehman Regional Historic Preservation Officer

JL: bfr

Enclosures

cc: Mr. M. Wayne Donaldson State Historic Preservation Officer California Department of Parks & Recreation Office of Historic Preservation 1416 9th St, Room 1442-7 Sacramento, CA 95814



Chairman Mark Romero Mesa Grande Band of Mission Indians 27000 Black Canyon Rd Santa Ysabel, CA 92070

Re: San Ysidro Port of Entry Expansion Project, Section 106 Consultation

Dear Chairman Romero,

The U.S. General Services Administration (GSA) is planning to expand and reconfigure the existing facilities at the San Ysidro U.S. Port of Entry (POE). This project is considered an undertaking subject to review under Section 106 (36 CFR Part 800) of the National Historic Preservation Act (NHPA).

The San Ysidro Port of Entry, located between San Diego, CA and Tijuana, Mexico, is the busiest port of entry in the United States (Fig 1). The San Ysidro Port of Entry functions as the inspection point for privately owned vehicles and pedestrians entering and leaving the U.S. As currently configured, the existing POE is insufficient in both space and design to handle the increasing pedestrian and vehicular traffic moving through the facility. Moreover, DHS is implementing programs both to increase security and to improve the flow of traffic at the U.S. borders. These programs require an increase in staff, space, and systems that cannot be accommodated in the current border station configuration (Fig 2).

In order to meet the increased traffic demands and new security programs, GSA is proposing to expand and reconfigure the existing border station. This project will include the demolition and new construction of most of the POE, including the main buildings and other support structures. In addition, a new southbound roadway with inspection facilities will be constructed to connect with Mexico's El Chaparral facility. The expanded facility will consist of 225,000 square feet of building space, 29 inbound vehicle lanes, two bus lanes, and six outbound vehicle lanes. The project is currently scheduled to be constructed in three phases, possibly commencing in 2010. GSA has carried out master planning studies of the site and has chosen a preferred master plan for the site (Fig 3).

Through consultation with the California Native American Heritage Commission, your tribe has been identified as potentially having a historical connection with the area. We request that you review the enclosed materials and inform us if you believe this project has potential to adversely impact resources significant to your tribe. A consultation meeting regarding this project is currently scheduled for February 4, 2009 onsite at the San Ysidro POE. If you would like to participate in this consultation meeting, or if you have any questions, please contact me at jane.lehman@gsa.gov or (415) 522-3098.

Sincerely,

Jane Lehman Regional Historic Preservation Officer

JL: bfr

Enclosures

cc: Mr. M. Wayne Donaldson State Historic Preservation Officer California Department of Parks & Recreation Office of Historic Preservation 1416 9th St, Room 1442-7 Sacramento, CA 95814



Chairman Allen E. Lawson San Pasqual Band of Mission Indians 27548 North Lake Wolford Road, Level #3 Valley Center, CA 92082

Re: San Ysidro Port of Entry Expansion Project, Section 106 Consultation

Dear Chairman Lawson,

The U.S. General Services Administration (GSA) is planning to expand and reconfigure the existing facilities at the San Ysidro U.S. Port of Entry (POE). This project is considered an undertaking subject to review under Section 106 (36 CFR Part 800) of the National Historic Preservation Act (NHPA).

The San Ysidro Port of Entry, located between San Diego, CA and Tijuana, Mexico, is the busiest port of entry in the United States (Fig 1). The San Ysidro Port of Entry functions as the inspection point for privately owned vehicles and pedestrians entering and leaving the U.S. As currently configured, the existing POE is insufficient in both space and design to handle the increasing pedestrian and vehicular traffic moving through the facility. Moreover, DHS is implementing programs both to increase security and to improve the flow of traffic at the U.S. borders. These programs require an increase in staff, space, and systems that cannot be accommodated in the current border station configuration (Fig 2).

In order to meet the increased traffic demands and new security programs, GSA is proposing to expand and reconfigure the existing border station. This project will include the demolition and new construction of most of the POE, including the main buildings and other support structures. In addition, a new southbound roadway with inspection facilities will be constructed to connect with Mexico's El Chaparral facility. The expanded facility will consist of 225,000 square feet of building space, 29 inbound vehicle lanes, two bus lanes, and six outbound vehicle lanes. The project is currently scheduled to be constructed in three phases, possibly commencing in 2010. GSA has carried out master planning studies of the site and has chosen a preferred master plan for the site (Fig 3).

Through consultation with the California Native American Heritage Commission, your tribe has been identified as potentially having a historical connection with the area. We request that you review the enclosed materials and inform us if you believe this project has potential to adversely impact resources significant to your tribe. A consultation meeting regarding this project is currently scheduled for February 4, 2009 onsite at the San Ysidro POE. If you would like to participate in this consultation meeting, or if you have any questions, please contact me at jane.lehman@gsa.gov or (415) 522-3098.

Sincerely,

Jane Lehman Regional Historic Preservation Officer

JL: bfr

Enclosures

cc: Mr. M. Wayne Donaldson State Historic Preservation Officer California Department of Parks & Recreation Office of Historic Preservation 1416 9th St, Room 1442-7 Sacramento, CA 95814



Spokesman Johnny Hernandez Santa Ysabel Band of Mission Indians HWY 79-Schoolhouse Canyon Rd Santa Ysabel, CA 92070

Re: San Ysidro Port of Entry Expansion Project, Section 106 Consultation

Dear Spokesman Hernandez,

The U.S. General Services Administration (GSA) is planning to expand and reconfigure the existing facilities at the San Ysidro U.S. Port of Entry (POE). This project is considered an undertaking subject to review under Section 106 (36 CFR Part 800) of the National Historic Preservation Act (NHPA).

The San Ysidro Port of Entry, located between San Diego, CA and Tijuana, Mexico, is the busiest port of entry in the United States (Fig 1). The San Ysidro Port of Entry functions as the inspection point for privately owned vehicles and pedestrians entering and leaving the U.S. As currently configured, the existing POE is insufficient in both space and design to handle the increasing pedestrian and vehicular traffic moving through the facility. Moreover, DHS is implementing programs both to increase security and to improve the flow of traffic at the U.S. borders. These programs require an increase in staff, space, and systems that cannot be accommodated in the current border station configuration (Fig 2).

In order to meet the increased traffic demands and new security programs, GSA is proposing to expand and reconfigure the existing border station. This project will include the demolition and new construction of most of the POE, including the main buildings and other support structures. In addition, a new southbound roadway with inspection facilities will be constructed to connect with Mexico's El Chaparral facility. The expanded facility will consist of 225,000 square feet of building space, 29 inbound vehicle lanes, two bus lanes, and six outbound vehicle lanes. The project is currently scheduled to be constructed in three phases, possibly commencing in 2010. GSA has carried out master planning studies of the site and has chosen a preferred master plan for the site (Fig 3).

Through consultation with the California Native American Heritage Commission, your tribe has been identified as potentially having a historical connection with the area. We request that you review the enclosed materials and inform us if you believe this project has potential to adversely impact resources significant to your tribe. A consultation meeting regarding this project is currently scheduled for February 4, 2009 onsite at the San Ysidro POE. If you would like to participate in this consultation meeting, or if you have any questions, please contact me at jane.lehman@gsa.gov or (415) 522-3098.

Sincerely,

Jane Lehman Regional Historic Preservation Officer

JL: bfr

Enclosures

cc: Mr. M. Wayne Donaldson State Historic Preservation Officer California Department of Parks & Recreation Office of Historic Preservation 1416 9th St, Room 1442-7 Sacramento, CA 95814



Chairman Daniel J. Tucker Sycuan Band of Mission Indians 5459 Dehesa Road El Cajon, CA 92019

Re: San Ysidro Port of Entry Expansion Project, Section 106 Consultation

Dear Chairman Tucker,

The U.S. General Services Administration (GSA) is planning to expand and reconfigure the existing facilities at the San Ysidro U.S. Port of Entry (POE). This project is considered an undertaking subject to review under Section 106 (36 CFR Part 800) of the National Historic Preservation Act (NHPA).

The San Ysidro Port of Entry, located between San Diego, CA and Tijuana, Mexico, is the busiest port of entry in the United States (Fig 1). The San Ysidro Port of Entry functions as the inspection point for privately owned vehicles and pedestrians entering and leaving the U.S. As currently configured, the existing POE is insufficient in both space and design to handle the increasing pedestrian and vehicular traffic moving through the facility. Moreover, DHS is implementing programs both to increase security and to improve the flow of traffic at the U.S. borders. These programs require an increase in staff, space, and systems that cannot be accommodated in the current border station configuration (Fig 2).

In order to meet the increased traffic demands and new security programs, GSA is proposing to expand and reconfigure the existing border station. This project will include the demolition and new construction of most of the POE, including the main buildings and other support structures. In addition, a new southbound roadway with inspection facilities will be constructed to connect with Mexico's El Chaparral facility. The expanded facility will consist of 225,000 square feet of building space, 29 inbound vehicle lanes, two bus lanes, and six outbound vehicle lanes. The project is currently scheduled to be constructed in three phases, possibly commencing in 2010. GSA has carried out master planning studies of the site and has chosen a preferred master plan for the site (Fig 3).

Through consultation with the California Native American Heritage Commission, your tribe has been identified as potentially having a historical connection with the area. We request that you review the enclosed materials and inform us if you believe this project has potential to adversely impact resources significant to your tribe. A consultation meeting regarding this project is currently scheduled for February 4, 2009 onsite at the San Ysidro POE. If you would like to participate in this consultation meeting, or if you have any questions, please contact me at jane.lehman@gsa.gov or (415) 522-3098.

Sincerely,

Jane Lehman Regional Historic Preservation Officer

JL: bfr

Enclosures

cc: Mr. M. Wayne Donaldson State Historic Preservation Officer California Department of Parks & Recreation Office of Historic Preservation 1416 9th St, Room 1442-7 Sacramento, CA 95814



Chairman Bobby L. Barrett Viejas Band of Mission Indians 1 Viejas Grande Rd Alpine, CA 91903

Re: San Ysidro Port of Entry Expansion Project, Section 106 Consultation

Dear Chairman Barrett,

The U.S. General Services Administration (GSA) is planning to expand and reconfigure the existing facilities at the San Ysidro U.S. Port of Entry (POE). This project is considered an undertaking subject to review under Section 106 (36 CFR Part 800) of the National Historic Preservation Act (NHPA).

The San Ysidro Port of Entry, located between San Diego, CA and Tijuana, Mexico, is the busiest port of entry in the United States (Fig 1). The San Ysidro Port of Entry functions as the inspection point for privately owned vehicles and pedestrians entering and leaving the U.S. As currently configured, the existing POE is insufficient in both space and design to handle the increasing pedestrian and vehicular traffic moving through the facility. Moreover, DHS is implementing programs both to increase security and to improve the flow of traffic at the U.S. borders. These programs require an increase in staff, space, and systems that cannot be accommodated in the current border station configuration (Fig 2).

In order to meet the increased traffic demands and new security programs, GSA is proposing to expand and reconfigure the existing border station. This project will include the demolition and new construction of most of the POE, including the main buildings and other support structures. In addition, a new southbound roadway with inspection facilities will be constructed to connect with Mexico's El Chaparral facility. The expanded facility will consist of 225,000 square feet of building space, 29 inbound vehicle lanes, two bus lanes, and six outbound vehicle lanes. The project is currently scheduled to be constructed in three phases, possibly commencing in 2010. GSA has carried out master planning studies of the site and has chosen a preferred master plan for the site (Fig 3).

Through consultation with the California Native American Heritage Commission, your tribe has been identified as potentially having a historical connection with the area. We request that you review the enclosed materials and inform us if you believe this project has potential to adversely impact resources significant to your tribe. A consultation meeting regarding this project is currently scheduled for February 4, 2009 onsite at the San Ysidro POE. If you would like to participate in this consultation meeting, or if you have any questions, please contact me at jane.lehman@gsa.gov or (415) 522-3098.

Sincerely,

Jane Lehman Regional Historic Preservation Officer

JL: bfr

Enclosures

cc: Mr. M. Wayne Donaldson State Historic Preservation Officer California Department of Parks & Recreation Office of Historic Preservation 1416 9th St, Room 1442-7 Sacramento, CA 95814

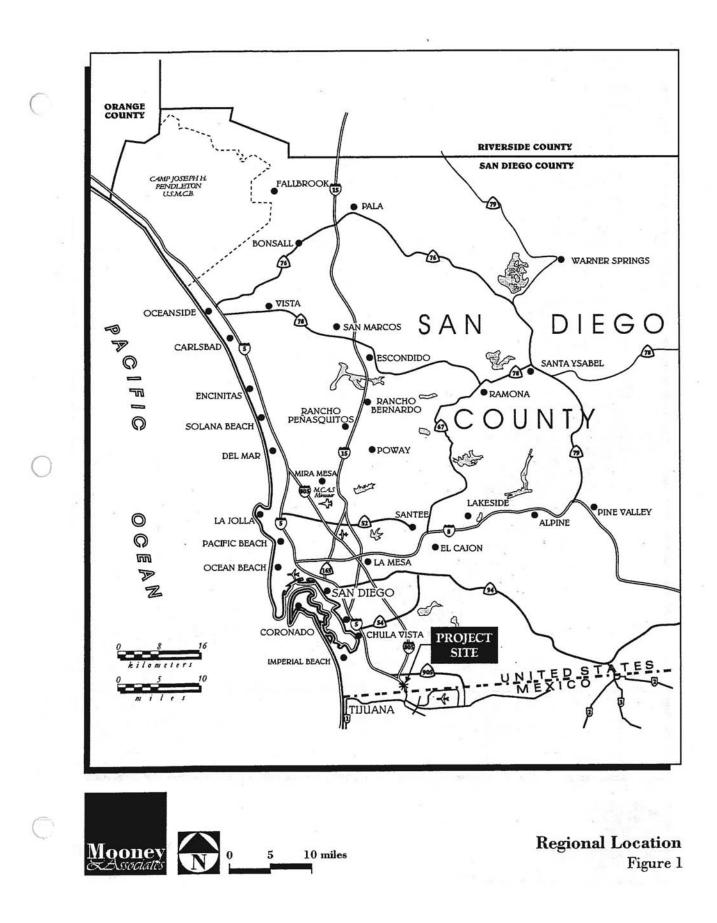


Figure 1 - Regional Location




Figure 2 – Existing San Ysidro Port of Entry, c. 2000

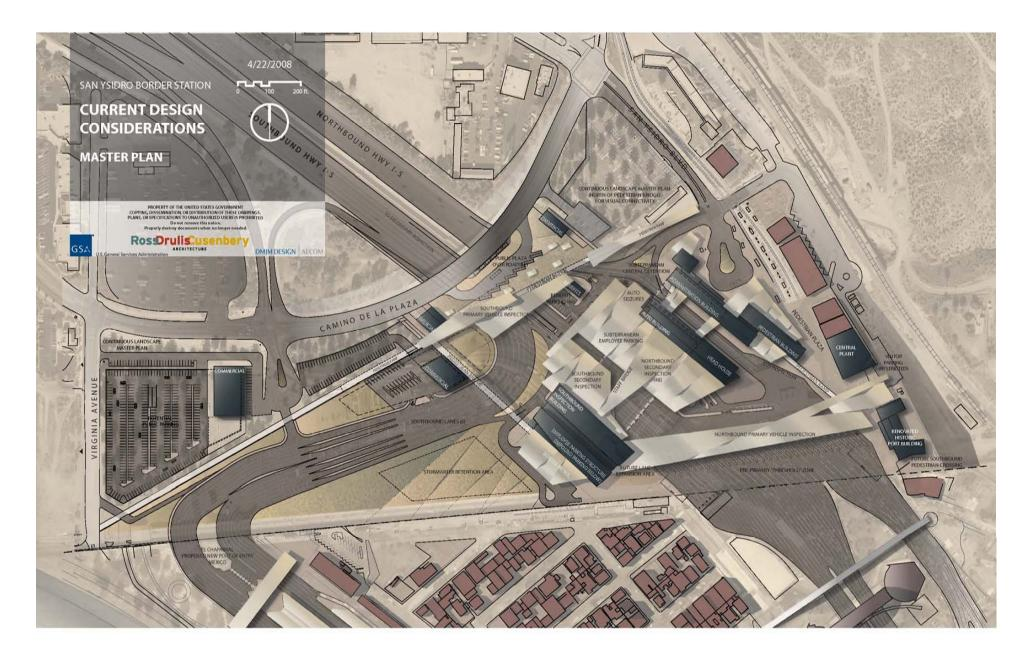


Figure 3 - San Ysidro expansion project, preferred master plan



Figure 4 - Area of Potential Effect, aerial view




Figure 5 – Area of Potential Effect, oblique view